Thompson Hill Road Tax ID=30-30-86, ~62 ac) Ridgebury Township, Bradford County, PA

Geologic Summary

Zaengle Geoscience LLC

Don Zaengle Geologist

P.O. Box 242 14 Chase St. Worcester N.Y. 12197

DISCLAIMER

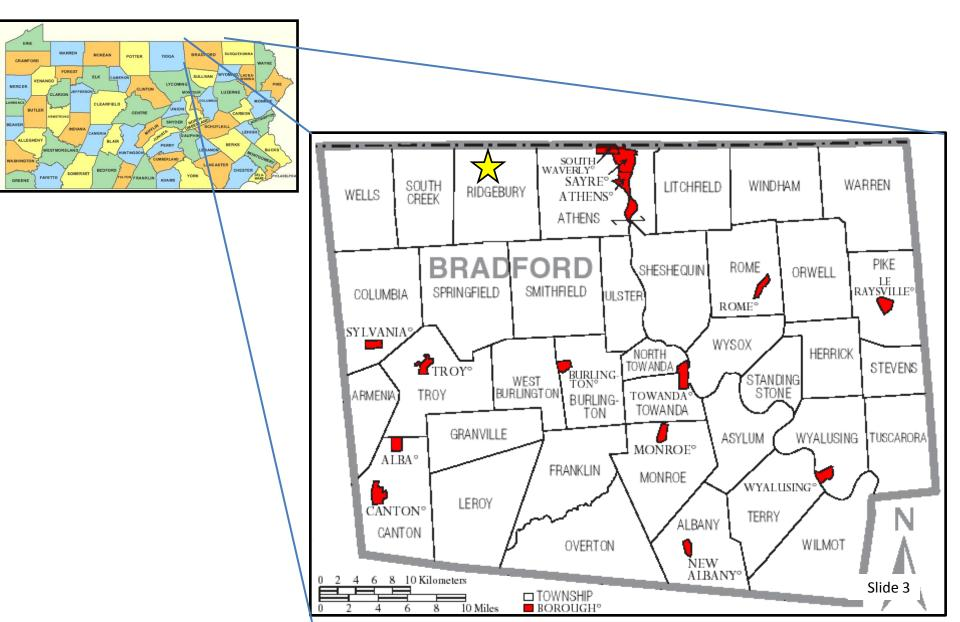
Information on the subject property set forth herein was originally compiled by Zaengle Geoscience LLC ("Zaengle") for Manzek Land Company ("MLC") c/o of Drake D. Nicholas, Esq., Receiver ("Receiver") to Manzek Land Company. The geologic information contained herein is a compilation of certain available geologic data for the subject property, Thompson Hill Road Tax ID=30-30-85, ~62 ac Ridgebury Township, Bradford County, PA. owned by MLC. Any party interested in purchasing the subject property must make their own evaluation of the subject property.

Zaengle, the Receiver and MLC disclaim any and all liability for information and/or statements contained herein and make no representation or warranty as to the completeness or accuracy of the enclosed presentation or the information contained herein, including any representation or warranty of any kind as to the amount of "in place" or recoverable oil and gas reserves (proved, probable or otherwise) attributable to the subject property, as to geological and engineering interpretations related thereto or as to process which will be received for production.

Any party interested in purchasing the subject property should understand that purchases of properties with potential "in place" or recoverable oil and gas reserves is making an investment which is subject to risks and uncertainties and is a highly speculative investment.



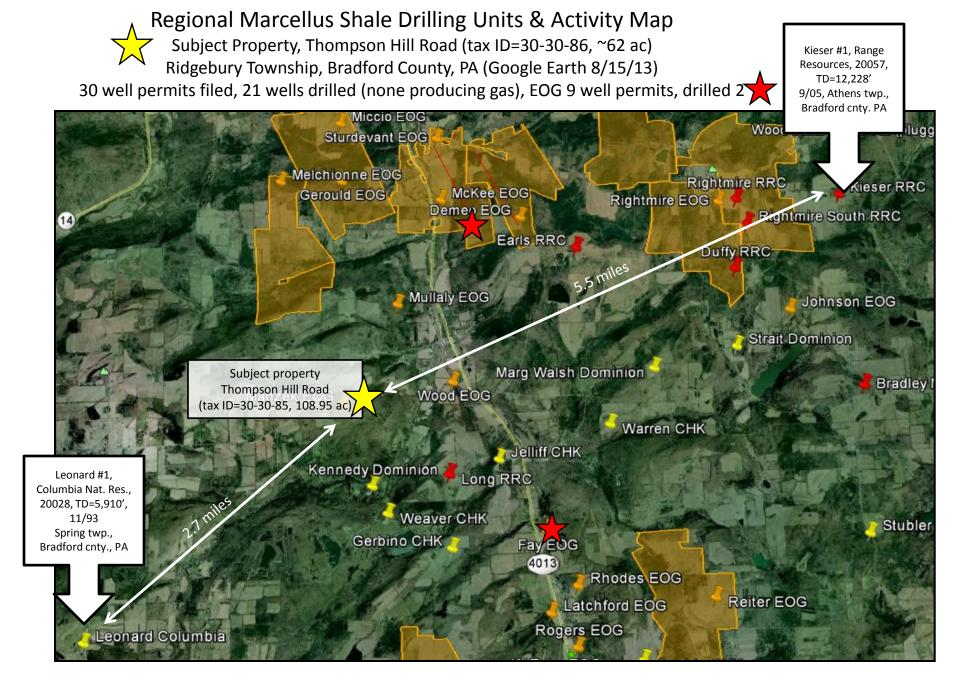
Location Map, Bradford County, PA Subject Property, Thompson Hill Road (tax ID=30-30-86, ~62 ac) Ridgebury Township, Bradford County, PA



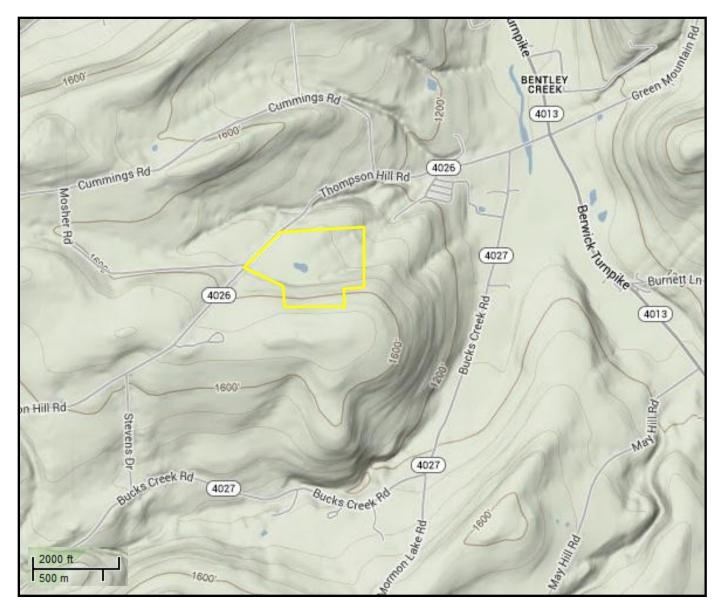
Тах Мар

Subject Property Location, Thompson Hill Road (tax ID=30-30-86, ~62 ac) Ridgebury Township, Bradford County, PA





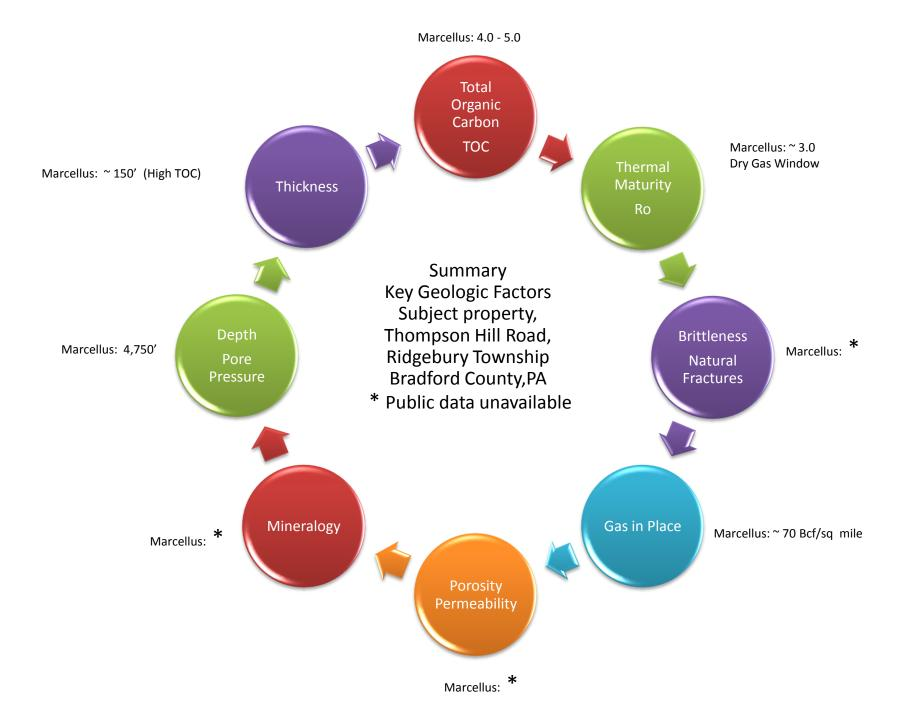
Topographic Map, Subject Property, Thompson Hill Road (tax ID=30-30-86, ~62 ac) Ridgebury Township, Bradford County, PA (Google Earth 8/15/13)



Geologic Section / Historic Production Subject Property, Thompson Hill Road (tax ID=30-30-86, ~62 ac) Ridgebury Township, Bradford County, PA

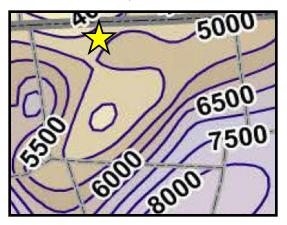
Г	Period		Group	Unit	Lithology	
		Upper	Genesee	Geneseo Shale		
	Devonian	Middle	Hamilton	Tully Limestone Marcellus Shale	Marcellus Shale	
		Lower	TriStates	Onondaga Lst Oriskany Sst		
			Heldeberg	Manlius Lst Rondout Dol Akron Dol	Stagecoa + Product	
No historic product in Ridgebury townsh		Upper	Salina	Bertie Shale Syracuse Salt Vernon Dol	Oriskany Production ~15 miles east Stagecoach field 1985 ~14 Bcf Currently used as gas storage field	
	Cambrian Ordovician Silurian		Lockport	Lockport Dol	strield	
				Rochester Sh Irondequoit Lst	Hetkines	
		Lower	Clinton	Sodus Shale		
				Oneida Sst		
		Upper	Medina Oswego Sst	Grimsby Sst Queenston Sst Lorraine Sltst Utica Shale		
			Trenton/ Black River	Trenton Lst	Trenton Black River Langdon Field NY	
				Black River Lst	~ 17 miles north , produced ~ 15.5 Bcf	
		Lower	Beeman- town	Tribes Hill Lst	currently producing.	
		Upper		Theresa Sst Little Falls Dol		
				Potsdam Sst		
		Precambrian Basement				

(R. Nyahay, J. Leone, L. Smith, J. Martin, D. Jarvie, 2007) Modified D. Zaengle 10/2008

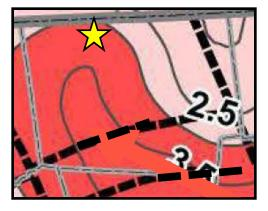


Regional Geologic Maps Subject Property, Thompson Hill Road, Ridgebury Township Bradford County,PA

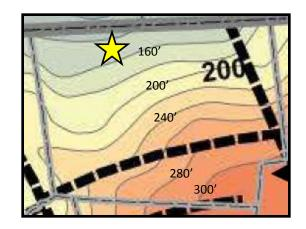
Regional Depth to base Marcellus Shale ~ 4,750'



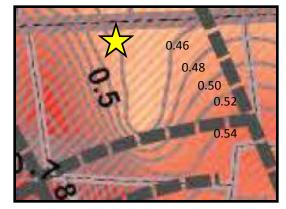
Thermal Maturation (Ro) Marcellus: ~ 3.0 Dry Gas Window



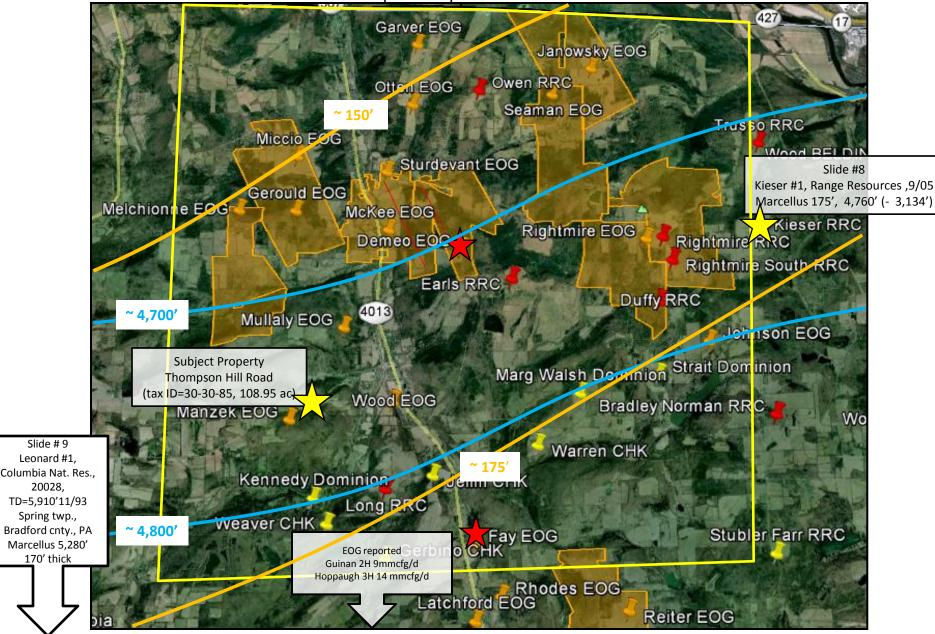
Gross Thickness ~ 150'



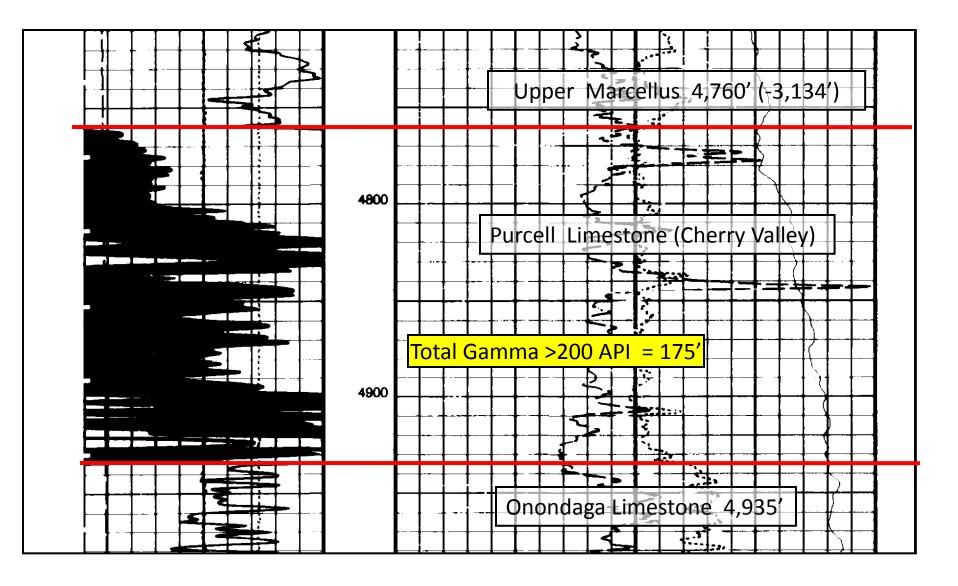
Pressure gradient (PSI/ft) 0.55 PSI/ft

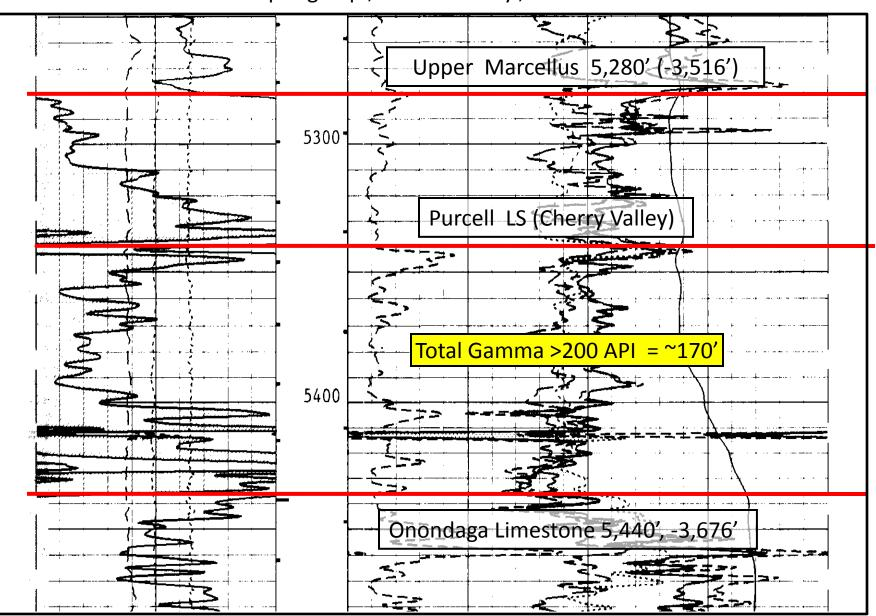


Subject Property, Thompson Hill Road (tax ID=30-30-86, ~62 ac) Ridgebury Township, Bradford County, PA (Google Earth 8/15/13) Marcellus shale depth to top = ____ Marcellus Shale thickness = ___



Type Log Kieser #1, Range Resources, 20057, TD=12,228', KB=1,626' 9/05, Athens twp., Bradford Cnty. PA

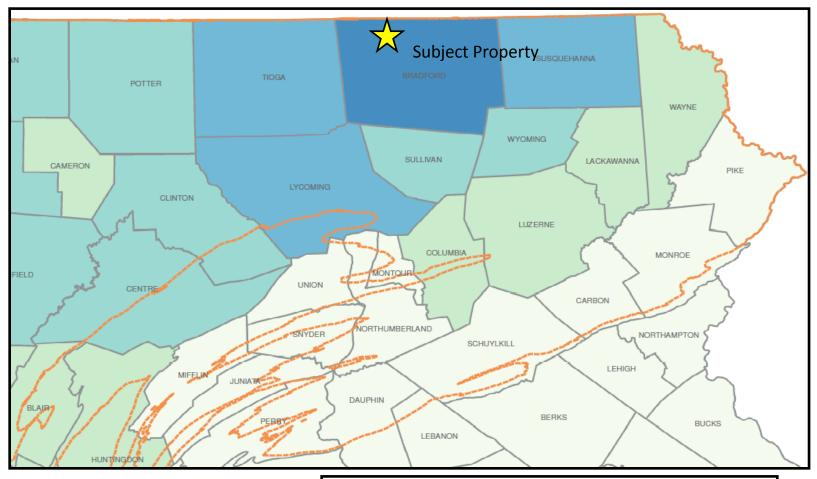




Type Log, Leonard #1, Columbia Nat. Res., 20028, TD=5,910', KB= 1,764', 11/93 Spring twp., Bradford Cnty., PA

Northeast PA, Number of Marcellus Shale Well Permits by County

(from Bradford County Office of Planning & Grants, "Primer on Natural gas development in Bradford County, PA", 1/21/13) (Data from DEP Oil and Gas Reports Website 1/21/13, http://www.portal.state.pa.us/portal/server.pt/community/oil_and_gas_reports/20297)



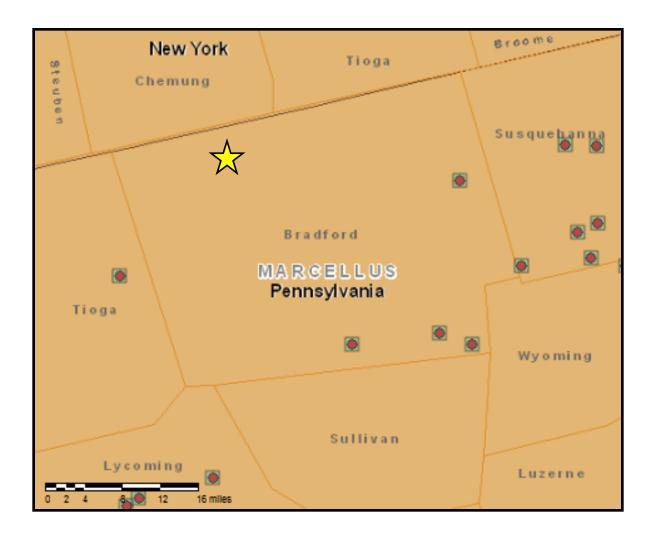


Number of Well Permits by County

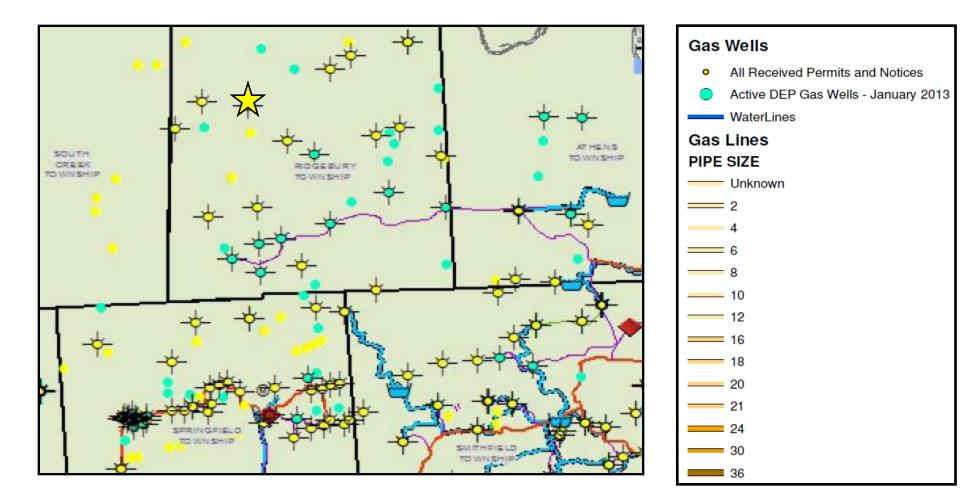
2544, BRADFORD	197, SULLIVAN	23, CAMBRIA	0, CARBON	0, MONTGOMERY
1601, TIOGA	189, CENTRE	16, COLUMBIA	0, CHESTER	0, MONTOUR
1248, WASHINGTON	165, CLINTON	15, LUZERNE	0, CUMBERLAND	0, NORTHAMPTON
1171, SUSQUEHANNA	140, MCKEAN	10, VENANGO	0, DELAWARE	0, NORTHUMBERLAND
1160, LYCOMING	105, JEFFERSON	9, BLAIR	0, DAUPHIN	0, PERRY
835, GREENE	85, CLARION	9, MERCER	0, ERIE	0, PHILADELPHIA
435, WESTMORELAND	82, INDIANA	9, WARREN	0, FRANKLIN	0, PIKE
400, BUTLER	80, BEAVER	4, WAYNE	0, FULTON	0, SCHUYLKILL
400, CLEARFIELD	51, SOMERSET	3, CRAWFORD	0, JUNIATA	0, SNYDER
339, FAYETTE	46, ALLEGHENY	2, HUNTINGDON	0, LANCASTER	0, UNION
254, ARMSTRONG	38, CAMERON	2, BEDFORD	0, LEBANON	0, YORK
250, WYOMING	37, LAWRENCE	0, ADAMS	0, LEHIGH	
231, POTTER	33, FOREST	0, BERKS	0, MIFFLIN	
200, ELK	29, LACKAWANNA	0, BUCKS	0, MONROE	

Ridgebury Township & surrounding townships Active Drilling Rig Count, Bradford County PA Subject Property, Thompson Hill Road (tax ID=30-30-86), Ridgebury Township, Bradford County, PA

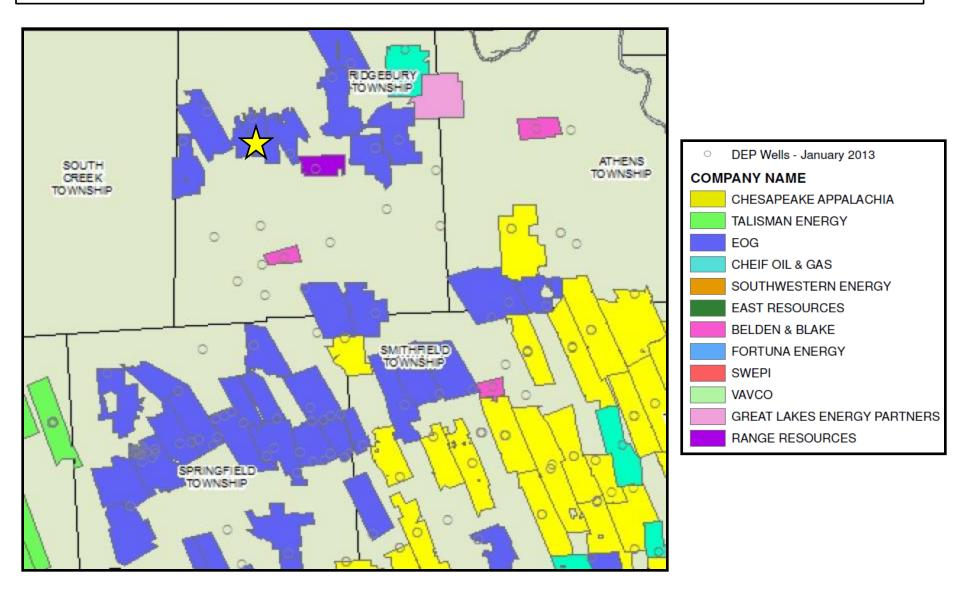
(from Bradford County Office of Planning & Grants, "Primer on Natural gas development in Bradford County, PA", 1/21/13) (Barker Hughes <u>http://gis.bakerhughesdirect.com/RigCounts</u>, July 12, 2013), 4 Rigs Drilling in Bradford County, PA,2 Rigs drilling in Wilmot Township,



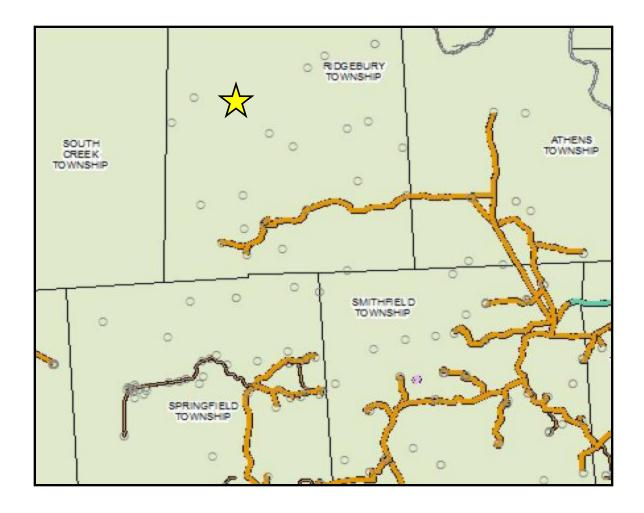
Ridgebury Township & surrounding townships Gas Well Activity Map, Bradford County PA Subject Property, Thompson Hill Road (tax ID=30-30-86), Ridgebury Township, Bradford County, PA (from Bradford County Office of Planning & Grants, "Primer on Natural gas development in Bradford County, PA", 1/21/13)

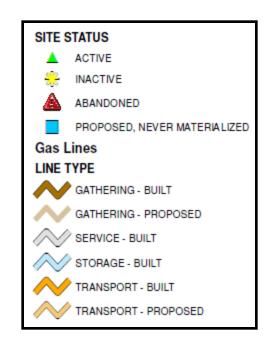


Ridgebury Township & surrounding townships Production Units, Bradford County PA Subject Property, Thompson Hill Road (tax ID=30-30-86), Ridgebury Township, Bradford County, PA (from Bradford County Office of Planning & Grants, "Primer on Natural gas development in Bradford County, PA", 1/21/13)

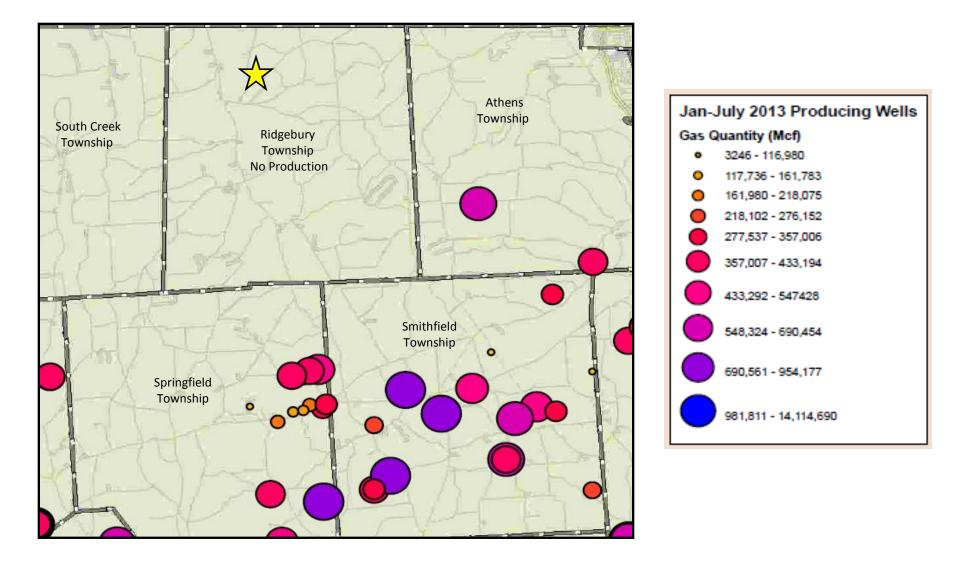


Ridgebury Township & surrounding townships Pipeline map, Bradford County PA Subject Property, Thompson Hill Road (tax ID=30-30-86), Ridgebury Township, Bradford County, PA (from Bradford County Office of Planning & Grants, "Primer on Natural gas development in Bradford County, PA", 1/21/13)





Ridgebury Township & surrounding townships Regional Production map, Bradford County PA Subject Property, Thompson Hill Road (tax ID=30-30-86), Ridgebury Township, Bradford County, PA (from Bradford County office of Planning & Grants, "Primer on Natural gas development in Bradford County, PA", 1/21/13)



Summary Subject Property

Thompson Hill Road (tax ID=30-30-86), Ridgebury Township, Bradford County, PA

- Within Core Marcellus Shale production fairway.
- Marcellus > 200 API gamma ~ 150' thick, depth ~ 4,750'
- High Marcellus Shale Total Organic Carbon (TOC) content 4.0 5.0 %.
- Within dry gas window Ro = 3.0, little if any processing required, high BTU value.
- Gas- in –place estimate for area (~ 70 Bcf/square mile).
- No Marcellus Shale production within Ridgebury Township.
- Limited pipeline access.
- Near high-demand northeastern natural gas markets.
- Abundant Water Resources near property. Within Susquehanna River Basin.