Black Road, Tax ID = 58-127-66, 22.7 ac Wilmot Township, Bradford County, PA

Geologic Summary

Zaengle Geoscience LLC

Don Zaengle Geologist

P.O. Box 242 14 Chase St. Worcester N.Y. 12197

DISCLAIMER

Information on the subject property set forth herein was originally compiled by Zaengle Geoscience LLC ("Zaengle") for Manzek Land Company ("MLC") c/o of Drake D. Nicholas, Esq., Receiver ("Receiver") to Manzek Land Company. The geologic information contained herein is a compilation of certain available geologic data for the subject property, Black Road, Tax ID = 58-127-66, 22.7 ac Wilmot Township, Bradford County, PA. owned by MLC. Any party interested in purchasing the subject property must make their own evaluation of the subject property and is responsible for performing their own due diligence on the subject property.

Zaengle, the Receiver and MLC disclaim any and all liability for information and/or statements contained herein and make no representation or warranty as to the completeness or accuracy of the enclosed presentation or the information contained herein, including any representation or warranty of any kind as to the amount of "in place" or recoverable oil and gas reserves (proved, probable or otherwise) attributable to the subject property, as to geological and engineering interpretations related thereto or as to process which will be received for production.

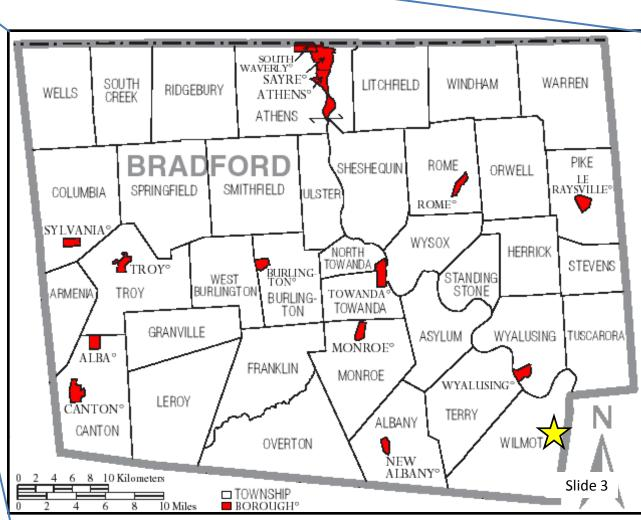
Any party interested in purchasing the subject property should understand that purchases of properties with potential "in place" or recoverable oil and gas reserves is making an investment which is subject to risks and uncertainties and is a highly speculative investment.

Location Map, Bradford County, PA

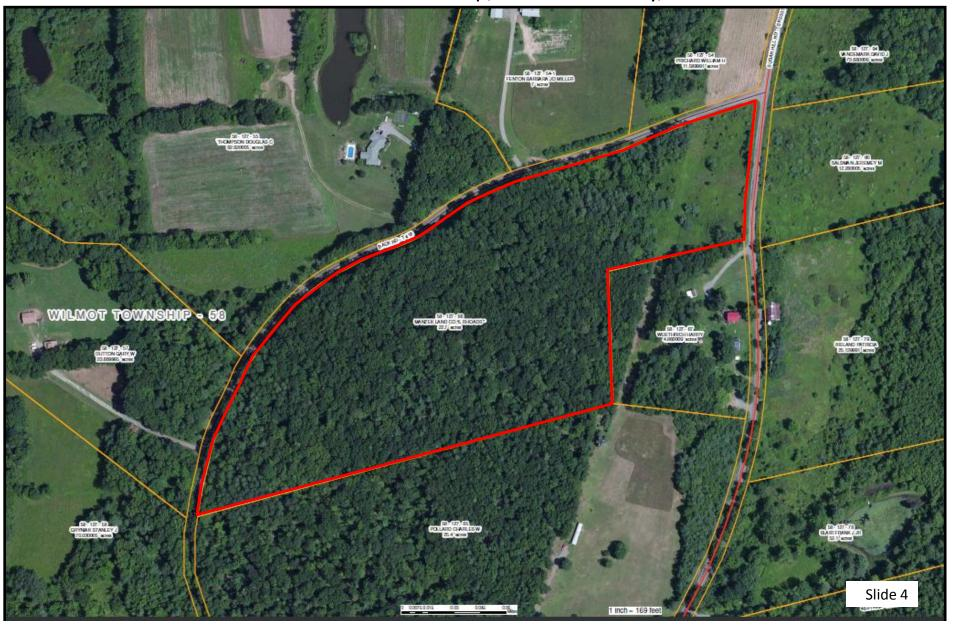
Subject Property, Black Road, Tax ID = 58-127-66, 22.7 ac

Wilmot Township, Bradford County, PA

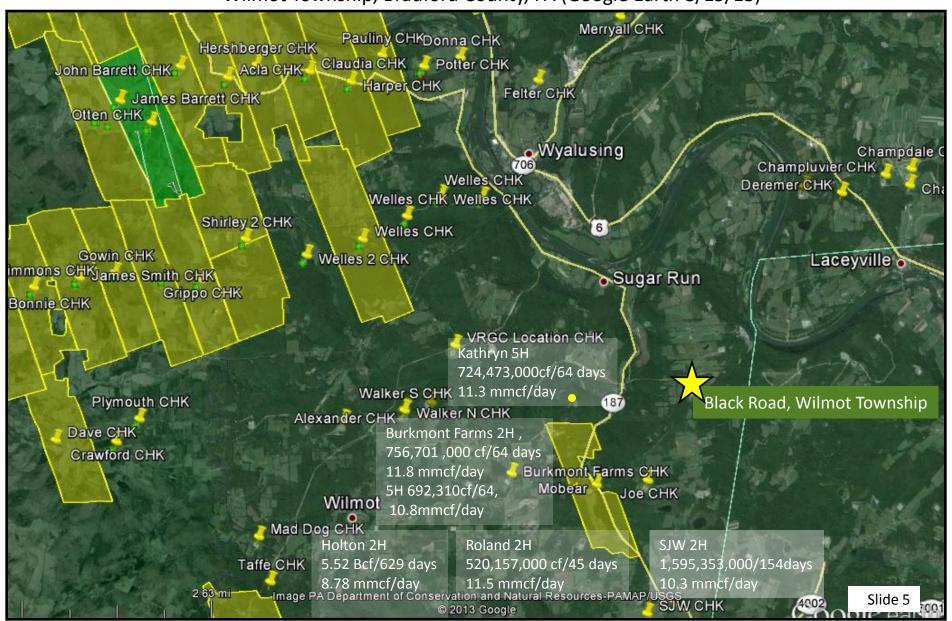




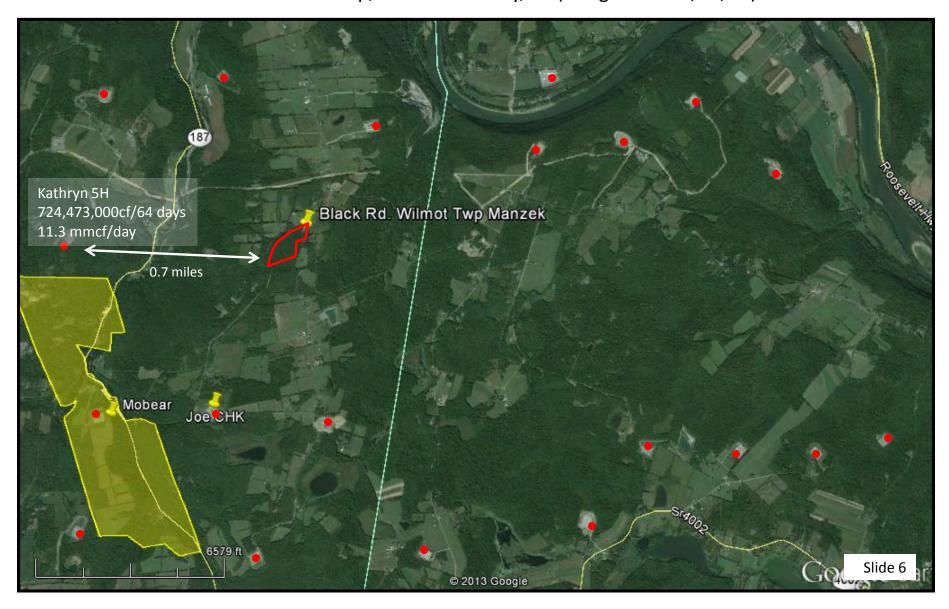
Tax Map, Subject Property (red), Black Road, Tax ID = 58-127-66, 22.7 ac Wilmot Township, Bradford County, PA



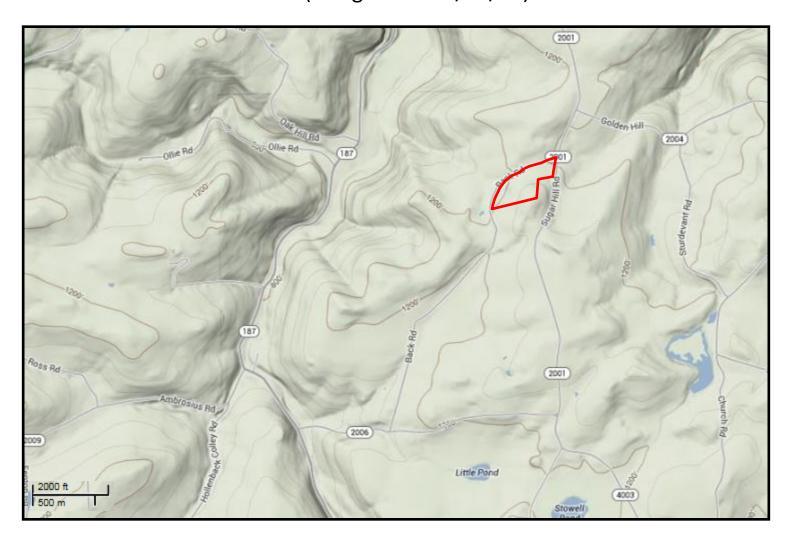
Regional Marcellus Shale Production Units & Production Subject Property, Black Road, Tax ID = 58-127-66, 22.7 ac Wilmot Township, Bradford County, PA (Google Earth 8/15/13)



Marcellus Shale Drilling Pads (●)
Subject Property, Black Road, Tax ID = 58-127-66 (red outline), 22.7 ac
Wilmot Township, Bradford County, PA (Google Earth 8/15/13)

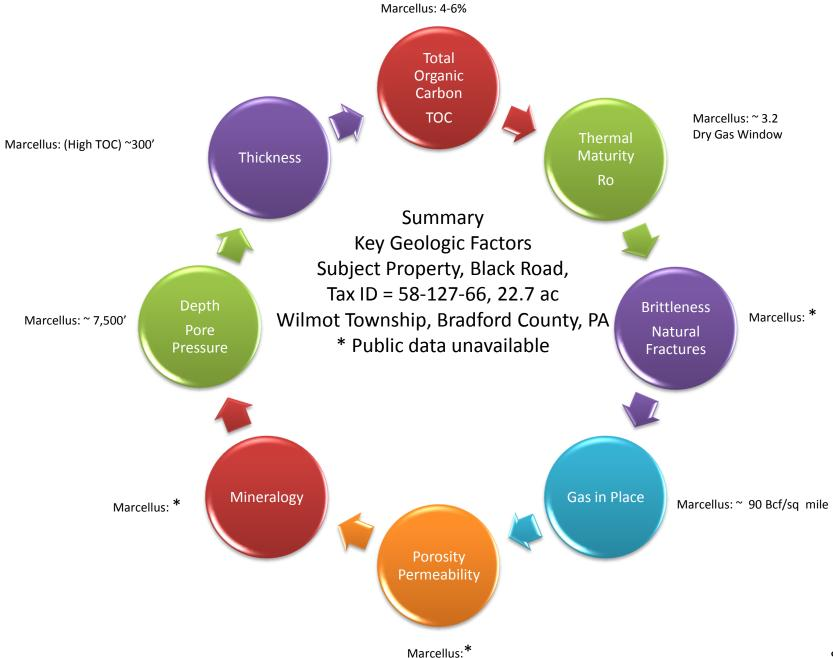


Topographic Map, Subject Property (red), Black Road, Tax ID = 58-127-66, 22.7 ac
Wilmot Township, Bradford County, PA
(Google Earth 8/15/13)



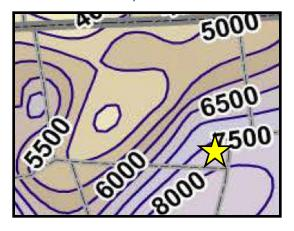
Geologic Section / Historic Production Subject Property, Gulf Road, Tax ID = 27-51-44, 14.0 ac Orwell Township, Bradford County, PA

	iod	Group	Unit	Lithology
Devonian	Upper	Genesee	Geneseo Shale	
	Middle	Hamilton	Tully Limestone Marcellus Shale	Marcellus Shale
	Lower	TriStates	Onondaga Lst Oriskany Sst	
		Heldeberg	Manlius Lst Rondout Dol Akron Dol	
Silurian	Upper	Salina	Bertie Shale Syracuse Salt Vernon Dol	
		Lockport	Lockport Dol	
			Rochester Sh Irondequoit Lst	Herkines:
	Lower	Clinton	Sodus Shale Oneida Sst	
		Medina	Grimsby Sst	
Ordovician	Upper	Oswego Sst	Queenston Sst Lorraine Sltst Utica Shale	
		Trenton/ Black River	Trenton Lst	
			Black River Lst	
	Lower	Beeman- town	Tribes Hill Lst	
Cambrian	Upper		Theresa Sst Little Falls Dol	
			Potsdam Sst	
	Prec	ambrian Baseme	ent	

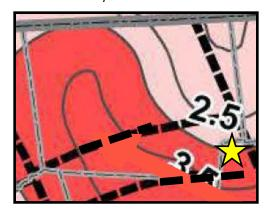


Regional Geologic Maps Subject Property, Black Road, Tax ID = 58-127-66, 22.7 ac Wilmot Township, Bradford County, PA

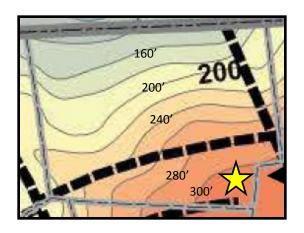
Regional Depth to base Marcellus Shale ~ 7,500'



Thermal Maturation (Ro) Marcellus: ~ 3.2 Dry Gas Window



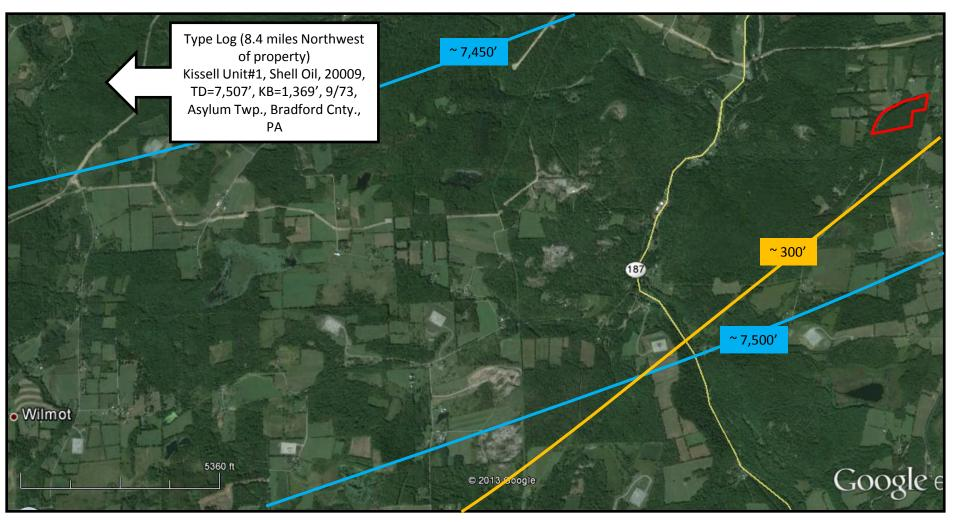
Gross Thickness ~ 350'



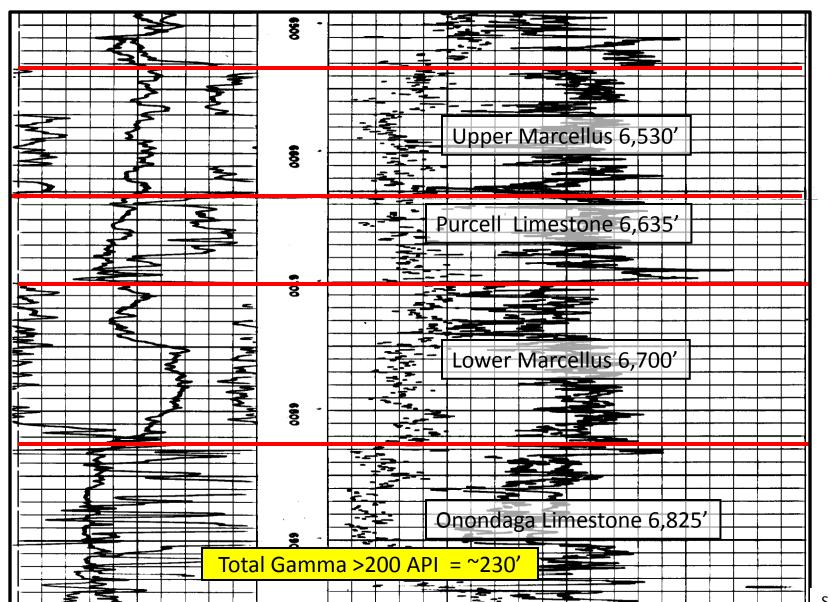
Pressure gradient (PSI/ft) 0.55 PSI/ft



Subject Property (red), Black Road, Tax ID = 58-127-66 (red outline), 22.7 ac Wilmot Township, Bradford County, PA Marcellus Shale Depth = ____ Thickness = ____ (Google Earth 8/15/13)

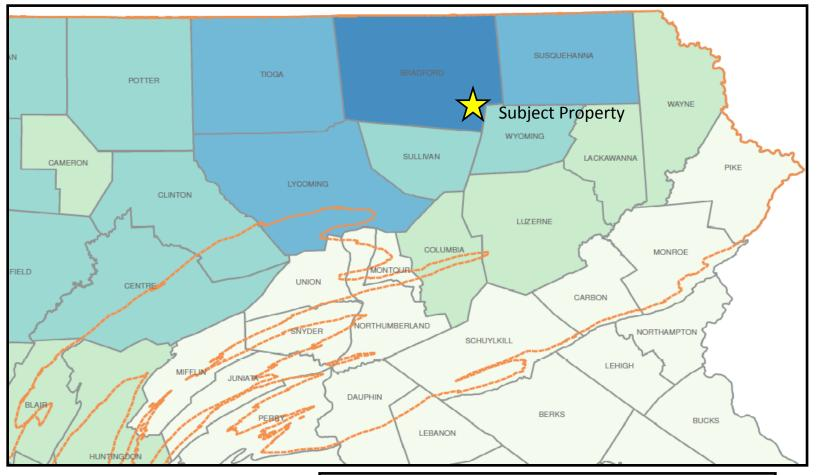


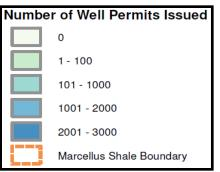
Type Log (8.4 miles Northwest of subject property)
Kissell Unit#1, Shell Oil, 015-20009, TD=7,507', Wyalusing Township, Bradford County, PA



Northeast PA, Number of Marcellus Shale Well Permits by County

(from Bradford County Office of Planning & Grants, "Primer on Natural gas development in Bradford County, PA", 1/21/13) (Data from DEP Oil and Gas Reports Website 1/21/13, http://www.portal.state.pa.us/portal/server.pt/community/oil_and_gas_reports/20297)





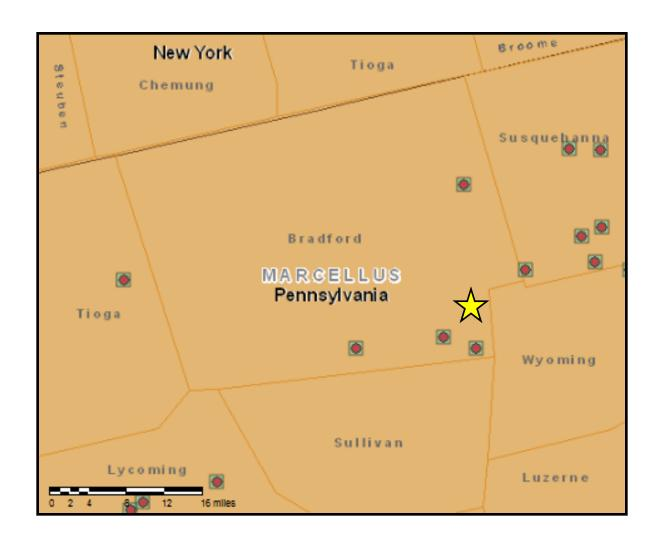


Wilmot Township & surrounding townships Active Drilling Rig Count, Bradford County PA

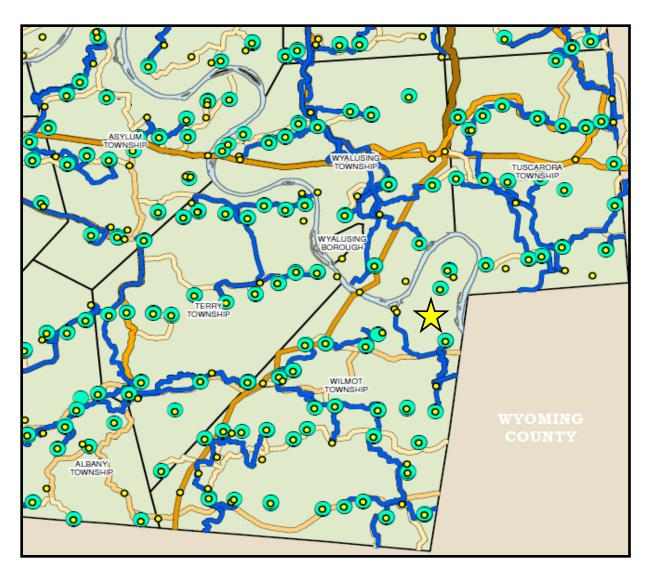
Subject Property, Black Road, Tax ID = 58-127-66, 22.7 ac, Wilmot Township, Bradford County, PA


(from Bradford County Office of Planning & Grants, "Primer on Natural gas development in Bradford County, PA", 1/21/13)

(Barker Hughes http://gis.bakerhughesdirect.com/RigCounts, July 12, 2013), 4 Rigs Drilling in Bradford County, PA,2 Rigs drilling in Wilmot Township,

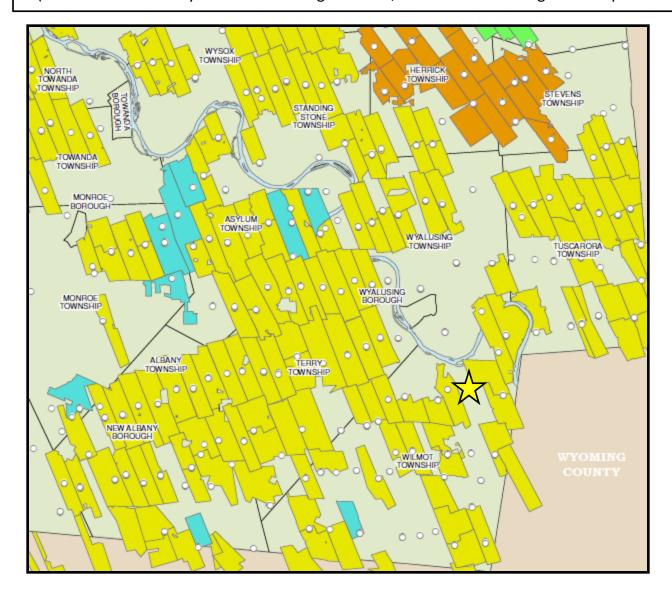


Wilmot Township & surrounding townships Gas Well Activity Map, Bradford County PA Subject Property, Black Road, Tax ID = 58-127-66, 22.7 ac, Wilmot Township, Bradford County, PA (from Bradford County Office of Planning & Grants, "Primer on Natural gas development in Bradford County, PA", 1/21/13)



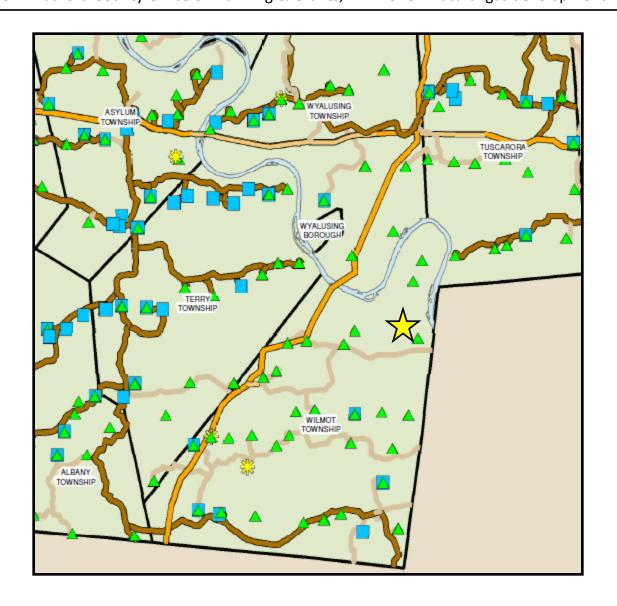


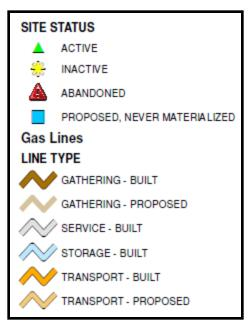
Wilmot Township & surrounding townships Production Units, Bradford County PA
Subject Property, Black Road, Tax ID = 58-127-66, 22.7 ac, Wilmot Township, Bradford County, PA
(from Bradford County Office of Planning & Grants, "Primer on Natural gas development in Bradford County, PA", 1/21/13)



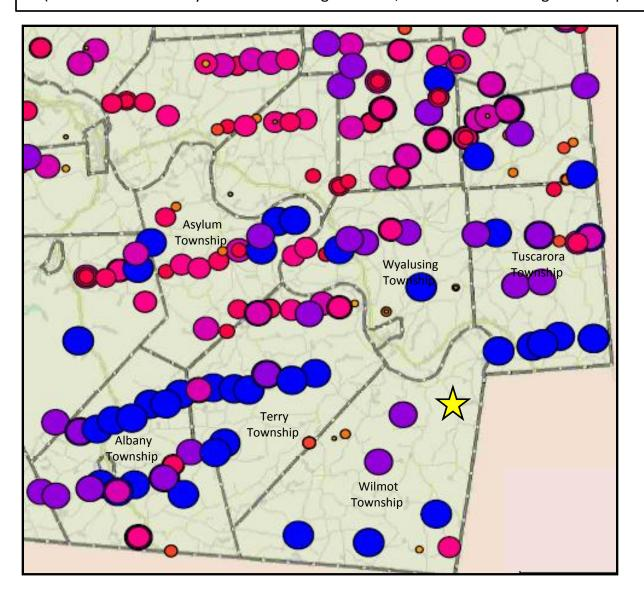



Wilmot Township & surrounding townships Pipeline map, Bradford County PA Subject Property, Black Road, Tax ID = 58-127-66, 22.7 ac, Wilmot Township, Bradford County, PA (from Bradford County Office of Planning & Grants, "Primer on Natural gas development in Bradford County, PA", 1/21/13)





Wilmot Township & surrounding townships Regional Production map, Bradford County PA Subject Property, Black Road, Tax ID = 58-127-66, 22.7 ac, Wilmot Township, Bradford County, PA (from Bradford County office of Planning & Grants, "Primer on Natural gas development in Bradford County, PA", 1/21/13)





Summary Subject Property Black Road, Tax ID = 58-127-66, 22.7 ac Wilmot Township, Bradford County, PA

- Within Core Marcellus Shale production fairway.
- Marcellus > 200 API gamma ~ 300' thick, depth ~ 7,500'
- High Marcellus Shale Total Organic Carbon (TOC) content 4.0 6.0 %.
- Within dry gas window Ro = 3.2, little if any processing required, high BTU value.
- Gas- in –place estimate for area (~ 90 Bcf/square mile).
- Bradford County, PA highest Marcellus Shale gas producing county in PA. High Marcellus Shale production within Wilmot township.
- Chesapeake aggressively drilling in the region (currently operating 5 drilling rigs).
- Tennessee 300 Pipeline ~ 5.5 miles north. Numerous drilling pads and proposed gathering lines in area.
- Excellent Economics relative to other dry gas shale plays. Near high-demand northeastern natural gas markets.
- Excellent Infrastructure (Railways, Roads) and access.
- Rural area, sparsely populated, with pro-drilling landowners.
- Abundant Water Resources near property. Within Susquehanna River Basin.